

For fishing regulation information, please refer to the NHFGD Freshwater Fishing Digest.

Contact: NHFGD Inland Fisheries Division, Concord
E-mail: fish@wildlife.nh.gov Phone: 603-271-2501

PAWTUCKAWAY LAKE Nottingham

FISHERY: Warmwater **ACRES:** 784

TROPIC LEVEL: MESO

AVG. DEPTH: 9 **MAX. DEPTH:** 50




SPECIES: SMB,LMB,ECP,BBH,
WP,BC,AE,YP

ADDITIONAL INFO: 6 MPH in Fundy Cove;
Shallow channel when low water

ACCESS: Pawtuckaway Lake Boat Ramp
(Fundy Cove)













Please contact NH Dept of Safety, Marine Patrol
for info. on water body/boat/motor restrictions:
(603) 293-2037 www.nhmarinepatrol.com

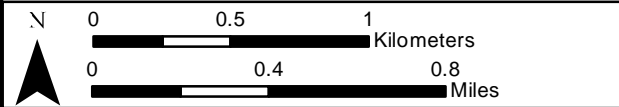
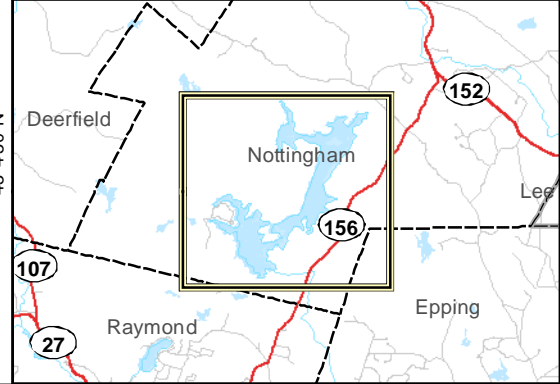
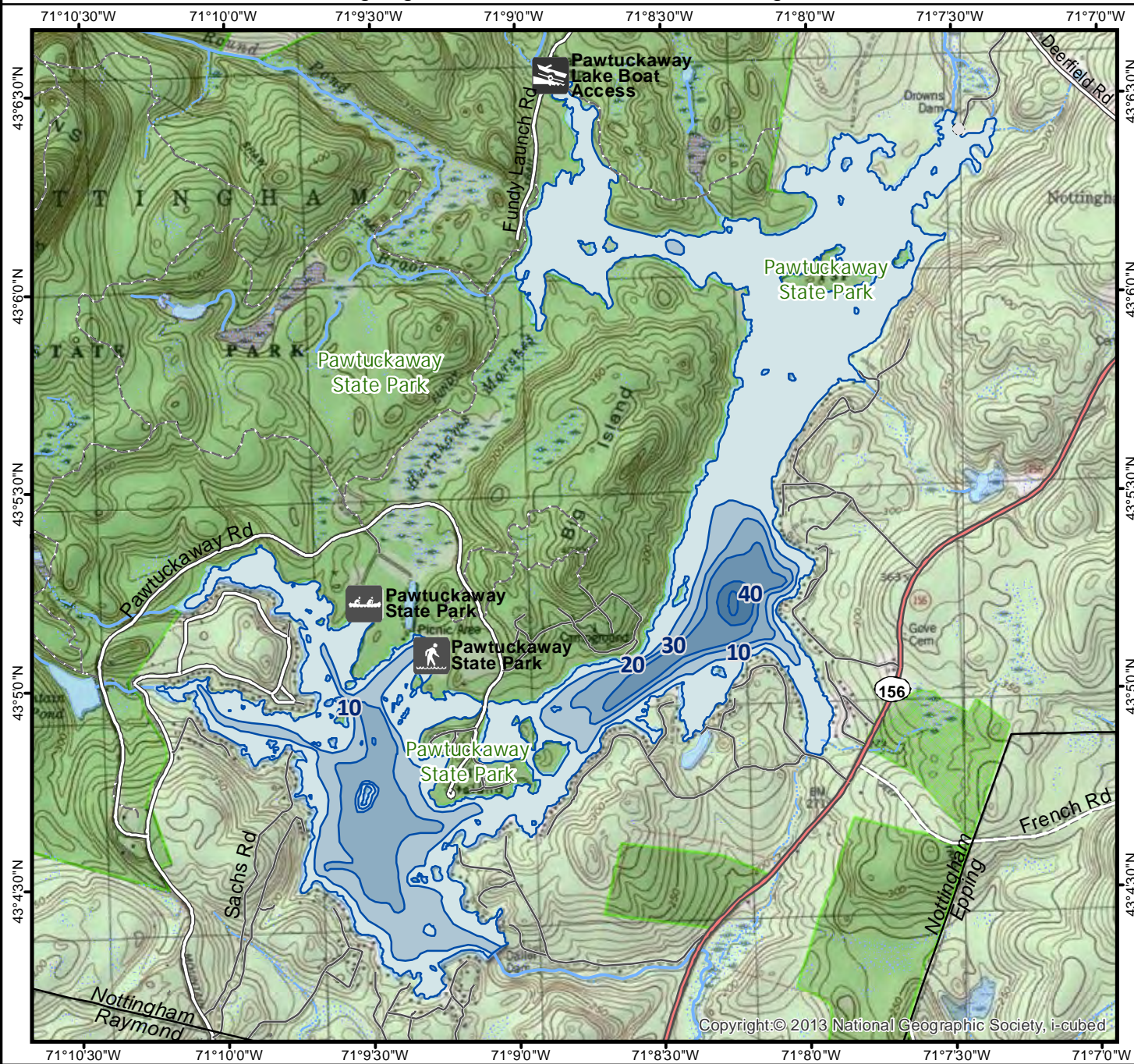
Public Water Access site

-  Canoe/cartop
-  Shorebank
-  Ramp

 Bathymetric contour (feet)

Bathymetry provided by the NH Department of
Environmental Services, Watershed Mgt Bureau

-  Town boundary
 -  Primary Route
 -  Road or Street
 -  Trail or other
 -  Stream or Shoreline
 -  Surface Water
 -  Wetland
 -  Conservation or Public land
 -  Cleared Forest
 -  Contour
 -  Building
 -  Restricted Access Conservation
- Source: USGS



Base map data from NH GRANIT at Earth Systems Research Center (UNH) and Open Street Map contributors. UNH, NH Fish & Game and the cooperating agencies make no claim as to the validity or reliability or to any implied uses of these data. NOT INTENDED FOR BOAT NAVIGATION.

Directions: Fundy Rd