

For fishing regulation information, please refer to the NHFGD Freshwater Fishing Digest.

Contact: NHFGD Region 1 (North Country), Lancaster  
E-mail: [reg1@wildlife.nh.gov](mailto:reg1@wildlife.nh.gov) Phone: 603-788-3164

## MOORE RESERVOIR Littleton

**FISHERY:** Cold/Warm      **ACRES:** 3181

**TROPIC LEVEL:**

**AVG. DEPTH:** 60      **MAX. DEPTH:** 120




**SPECIES:** EBT,RT,BT,SMB,LMB,ECP,  
BBH,NP,BC,RB,RS,YP

**ADDITIONAL INFO:**

**ACCESS:** Moore Dam Visitor Center;  
multiple access sites













Please contact NH Dept of Safety, Marine Patrol for info. on water body/boat/motor restrictions:  
(603) 293-2037    [www.nhmarinepatrol.com](http://www.nhmarinepatrol.com)

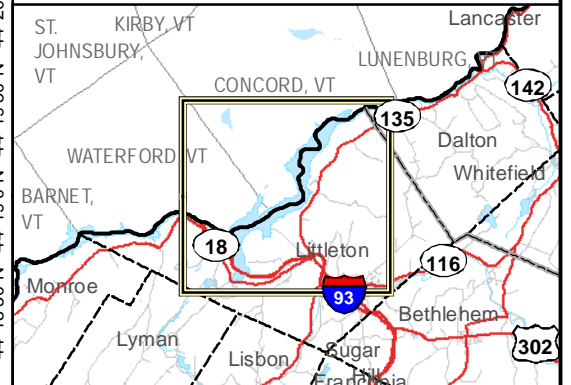
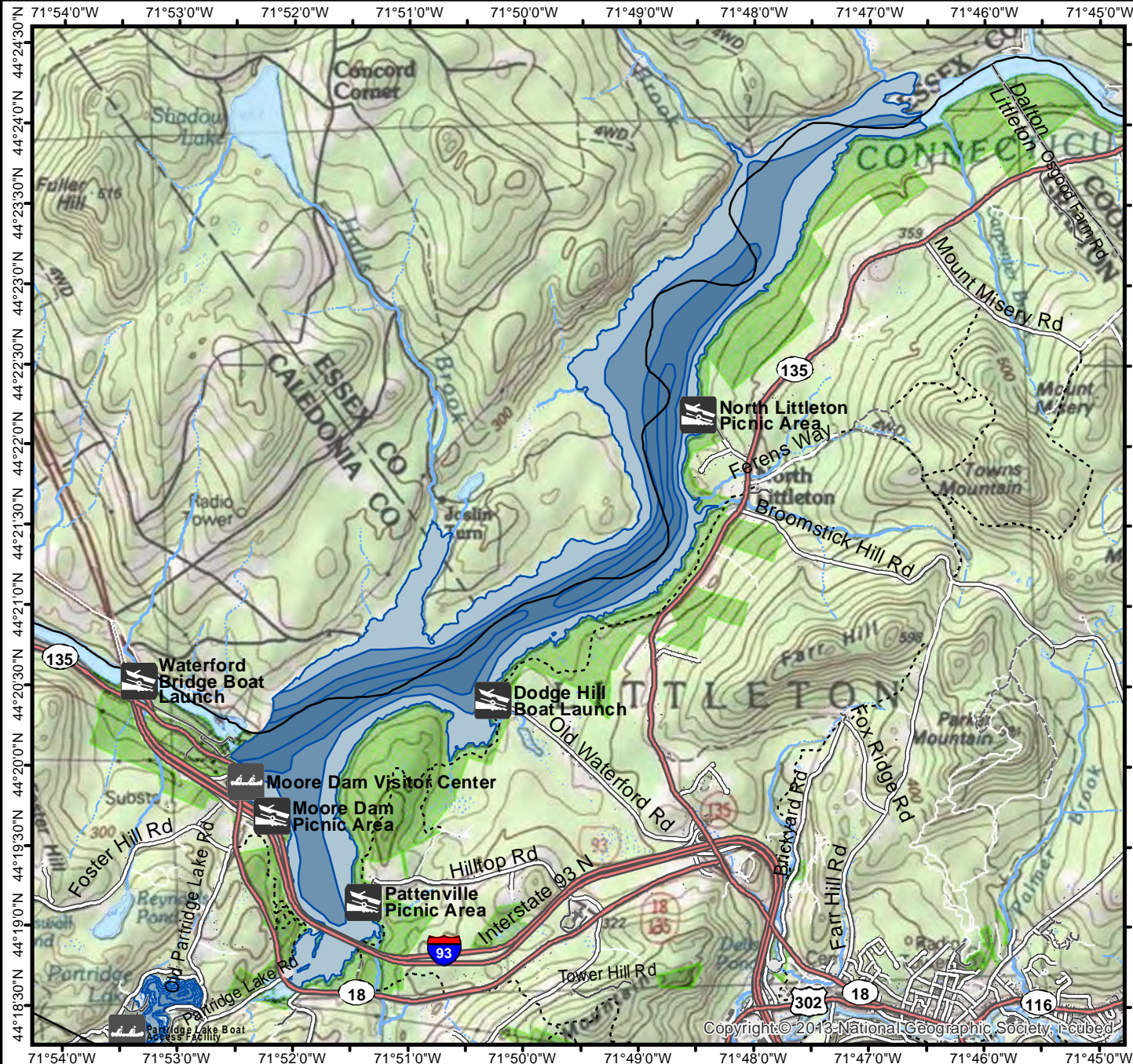
### Public Water Access site

-  Canoe/cartop
-  Shorebank
-  Ramp

 Bathymetric contour (feet)

Bathymetry provided by the NH Department of Environmental Services, Watershed Mgt Bureau

-  Town boundary
  -  Primary Route
  -  Road or Street
  -  Trail or other
  -  Stream or Shoreline
  -  Surface Water
  -  Wetland
  -  Conservation or Public land
  -  Cleared Forest
  -  Contour
  -  Building
  -  Restricted Access Conservation
- Source: USGS



Base map data from NH GRANIT at Earth Systems Research Center (UNH) and Open Street Map contributors. UNH, NH Fish & Game and the cooperating agencies make no claim as to the validity or reliability or to any implied uses of these data.  
**NOT INTENDED FOR BOAT NAVIGATION.**

**Directions:** Rt 135